

Fisheries and Aquaculture 1575A Lake Rd Sandy Point, Nova Scotia BOT 1W0

novascotia.ca

Aquaculture Site Register RE# 9003

Registry File Number:	RE#9003	Type:	Marine
Location:	Aspy Bay	Size:	28.85 HA
County:	Victoria	Site Map / Boundaries:	Refer to site map
Prior Issued Aquaculture Site:		AQ#0083	

Previously Authorized Species and Methods of Cultivation			
Species Type:	Common Species Name(s):	Methods of Cultivation:	
Shellfish	Blue mussel	Suspended	

Additional Species and Methods of Cultivation Eligible for Consideration ¹			
Species Type:	Common Species Name(s):	Methods of Cultivation:	
Shellfish	American oyster Bay scallop European oyster Giant sea scallop	Suspended	
Marine Plants	Sugar kelp Dulse Nori	Suspended	

¹ Subject to consultation with Federal and Provincial agencies per Subsection 40(1) of the *Aquaculture Licence and Lease Regulations*.

Site Description:

General Characteristics:

This site is located nearshore in the Northern region of North Harbour, Aspy Bay, North and East of Donalds Island.

Water Quality:

This site is located within an area classified as "approved" for harvesting of all species of bivalve mollusks by the Canadian Shellfish Sanitation Program as of November 30, 2023. This site is within the region known to be affected by the MSX.

Water Depth:

The most recent measurement indicated that the deepest portion of the site was 4.0m. Water depth should be confirmed by proponents at this site.

Gear Present:

The former licence/lease holder has identified the following aquaculture gear that is currently present within the site: 72 spat collector backlines including rope, sinkers, pyramids and screw anchors. This gear is reported to be in operating condition. Following a Call for Proposals, the Department shall provide a successful proponent with contact information for the former licence/lease holder to offer the purchase of the aquaculture gear on site.

Site History:

The previous licence and lease AQ#0083 was first issued in November, 1992, and was subsequently renewed until November 8, 2017.

This site was discontinued on November 8, 2017. As of October 24, 2023, the former licence/lease holder has not been issued a Certificate of Discharge pursuant to Section 62 of the Aquaculture Licence and Lease Regulations.

Performance Reviews Conducted by Administrator:

A performance review was conducted on the aquacultural operation of site AQ#0083, pursuant to Sections 71-72 of the *Aquaculture Licence and Lease Regulations* (the "Regulations"). Any concerns raised during the Performance Review have been added to the above site details.

Based on the performance review conducted above, AQ#0083 has been entered into the registry of aquaculture sites available for reallocation in the Province of Nova Scotia under Reference Number RE#9003.

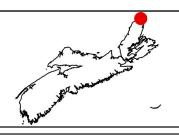
Doc ID: AQ-DSR-TEM-07

Version 1.0

Robert Ceschiutti	Date
Aquaculture Administrator	
Nova Scotia Department of Fisheries and Aquaculture	

Encl. Site Map



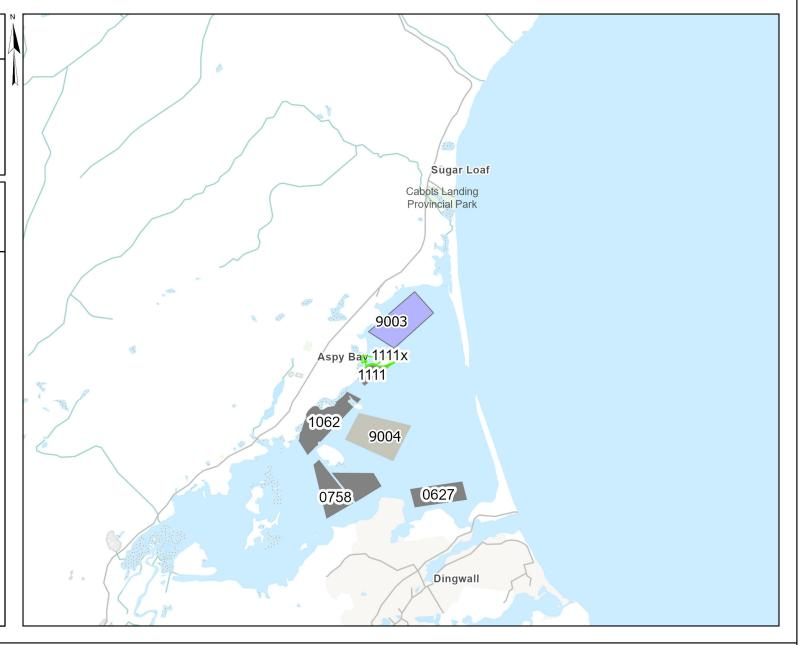


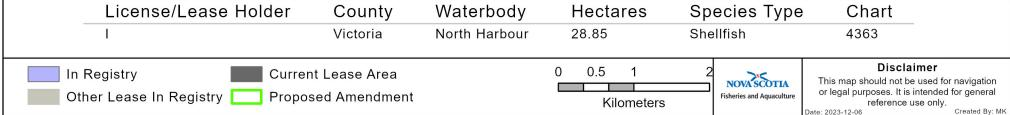
Aquaculture Site

9003

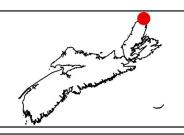
Corner	Latitude	Longitude		
1	46° 55' 37.996"	-60° 28' 40.092"		
2	46° 55′ 54.519″	-60° 28' 10.400"		
3	46° 55′ 45.168″	-60° 27' 59.071"		
4	46° 55′ 30.547″	-60° 28' 24.368"		
Centre	46° 55' 41.305"	-60° 28' 19.238"		

DATUM NAD 83 CSRS UTM Zone 19
The above coordinates are not from a legal survey





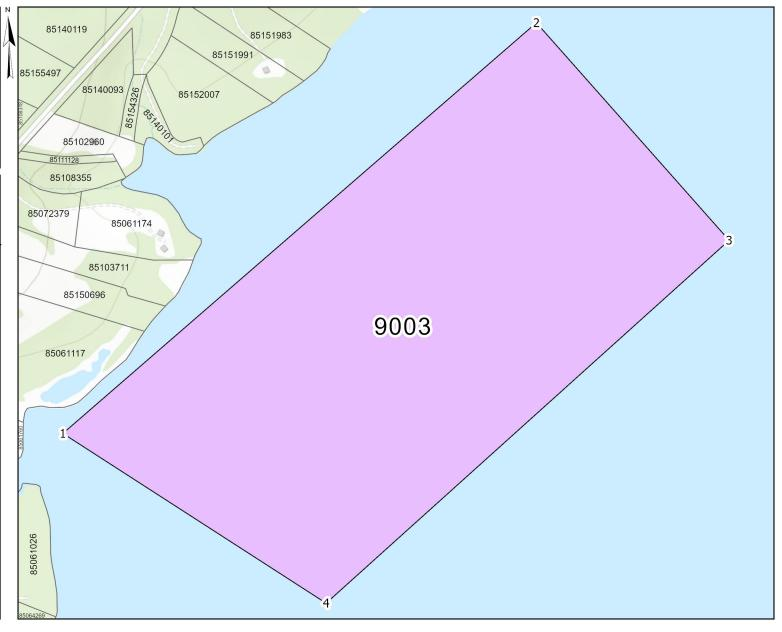
SCHEDULE A



Aquaculture Site 9003

Corner	Latitude	Longitude		
1	46° 55' 37.996"	-60° 28' 40.092"		
2	46° 55' 54.519"	-60° 28' 10.400"		
3	46° 55' 45.168"	-60° 27' 59.071"		
4	46° 55' 30.547"	-60° 28' 24.368"		
Centre	46° 55' 41.305"	-60° 28' 19.238"		

DATUM NAD 83 CSRS UTM Zone 19 The above coordinates are not from a legal survey



License/Lease Holder	County	Waterbody	Hectares	Species Type	Chart
I	Victoria	North Harbour	28.85	Shellfish	4363

In Registry [-] Current Issued Lease

180 270 90 Meters

Disclaimer

This map should not be used for navigation or legal purposes. It is intended for general reference use only.